

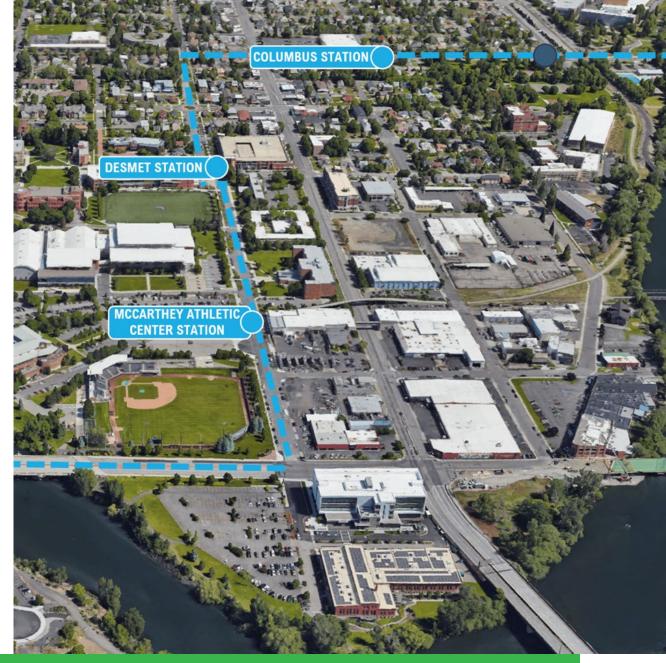
South Logan TOD Project

University District Board Update
June 7, 2023



South Logan Transit-Oriented Development (TOD) Project

Planning for mixed-use, walkable places along the STA City Line bus rapid transit route in the South Logan area of the Logan Neighborhood.



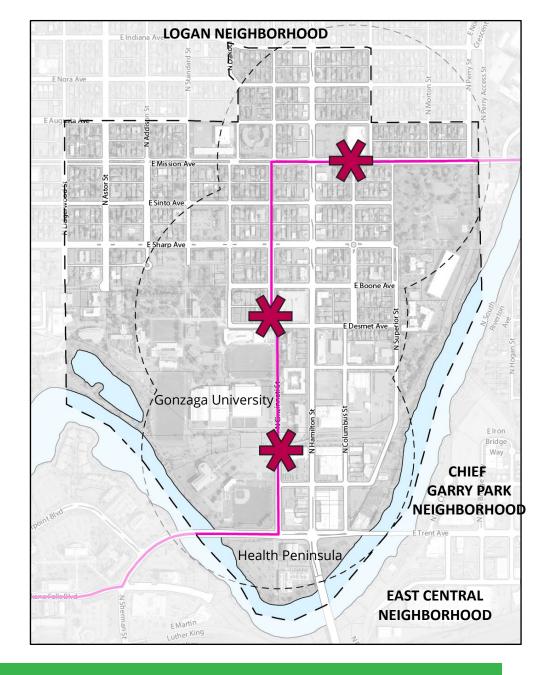


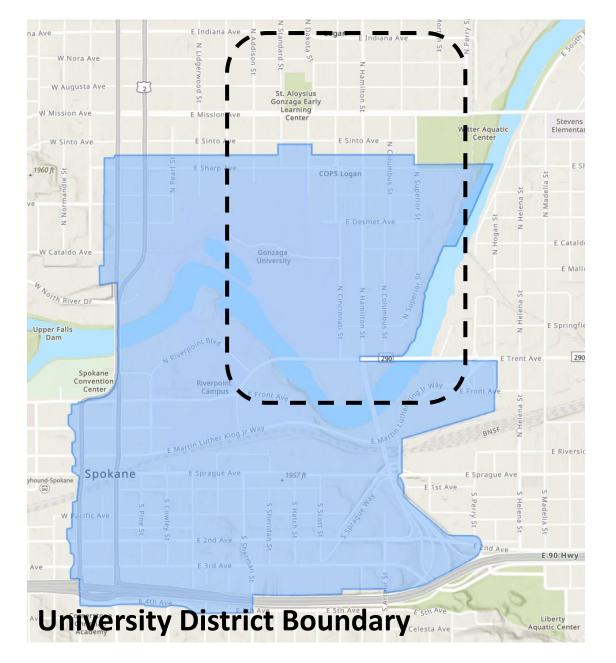
South Logan TOD Project Objectives:

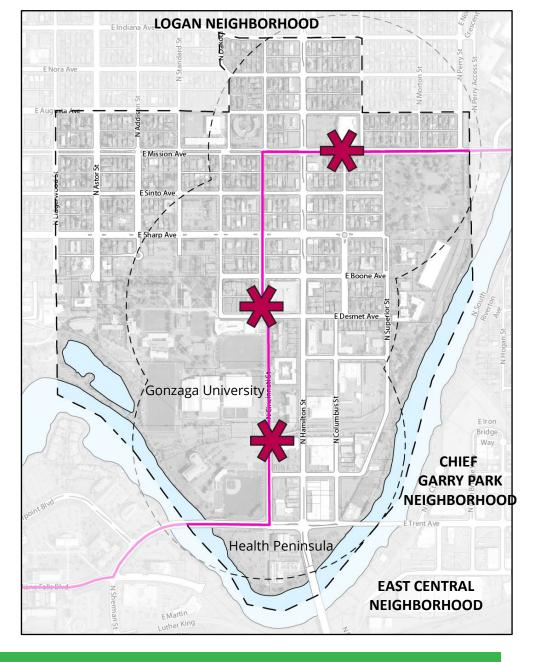
Review zoning and standards

Study environmental impacts early in the process

Create a plan and policies based on community vision







6/7/2023



Visit the City's <u>TOD Framework Study</u> for more.

Transit-Oriented
Development (TOD)
Guiding Principles

- Station Environment
- Destinations & Station Access
- Mixed Use, Higher Density, Pedestrian-Oriented, Multi-modal
- Transit-Supportive Policies
- Housing affordability, anti-displacement



Community Outreach

Community Survey

Community **Planning** Studio

Stakeholder **Interviews**

Online StoryMap

Plan Commission **Updates**

City Council **Updates**

Community **Updates**

Community **Tabling**

Gonzaga Forum

Blog Posts

Social Media

Email Newsletter

SOUTH LOGAN TRANSIT-ORIENTED DEVELOPMENT PLAN What We've Heard

Early Engagement Summary

The South Logan Transit-Oriented Development (TOD) Project will support more connectivity and livability in the South Logan area for the community, businesses, and organizations in the Logan Neighborhood. The recently built STA City Line bus rapid transit (BRT) route through this area presents an opportunity to create a focused community vision and policies that encourage mixed-use, walkable places close to transit. The project will produce a plan and policies, based on community vision, that provide a coordinated framework and development approach for the South Logan area. The project is also part of the City's ongoing efforts to enhance housing options, affordability, and mixed-use development in areas with good access to daily

The results of early engagement efforts for the planning process, including an online survey, community

Early engagement summary is available on the project webpage: my.spokanecity.org/southlogantod



Existing Conditions Report & Market Research Housing & Anti-Displacement Memo Preliminary Alternatives Memo

Materials online: <u>my.spokanecity.org/</u> <u>southlogantod</u>

Project Outcomes

Subarea Plan

A Subarea Plan
 provides the
 framework, goals, and
 policies for
 coordinated growth in
 this area



Project Outcomes

Subarea Plan

A Subarea Plan
 provides the
 framework, goals, and
 policies for
 coordinated growth in
 this area

Planned Action EIS

- A Planned Action EIS analyzes the impacts of many similar potential projects all at once, rather than one at a time
- Three action
 alternatives currently
 under review in Draft
 EIS (DEIS) covering a
 range of development
 scenarios

Project Outcomes

Subarea Plan

A Subarea Plan
 provides the
 framework, goals, and
 policies for
 coordinated growth in
 this area

Planned Action EIS

- A Planned Action EIS analyzes the impacts of many similar potential projects all at once, rather than one at a time
- Three action
 alternatives currently
 under review in Draft
 EIS (DEIS) covering a
 range of development
 scenarios


Planned Action Ordinance


- The Planned Action
 Ordinance outlines the criteria for a project to qualify as a planned action
- Projects that qualify as a planned action may use a streamlined permitting process

Draft South Logan TOD Plan & Draft Environmental Impact Statement (DEIS)

Published for public review and comment on May 9 – June 8, 2023

Draft materials online: my.spokanecity.org/
southlogantod





South Logan TOD Project Page

my.spokanecity.org/ southlogantod

Full presentation:



South Logan TOD Project



Overview

The South Logan Transit-Oriented Development (TOD) Project will support more connectivity and livability in the South Logan area for the community, businesses, and organizations in the Logan Neighborhood. The recently built STA City Line bus rapid transit route through this area presents an opportunity to create a focused community vision and policies that encourage mixed-use, walkable places close to transit. The project will focus around three City Line stations: McCarthey Athletic Center Station, Desmet Station, and Columbus Station. The outcome will be a plan and policies, based on community vision, that provide a coordinated framework and development approach for the South Logan area. The project is also part of the City's ongoing efforts to enhance housing options, affordability, and mixed-use development in areas with good access to daily needs, services, and jobs.



Project Updates

Be the first to get project updates.

Join the List

View Previous Updates



Contact Information

Maren Murphy, AICP Senior Planner mmurphy@spokanecity.org 509.625.6737

Tirrell Black, AICP Principal Planner tblack@spokanecity.org 509.625.6185

Related Links

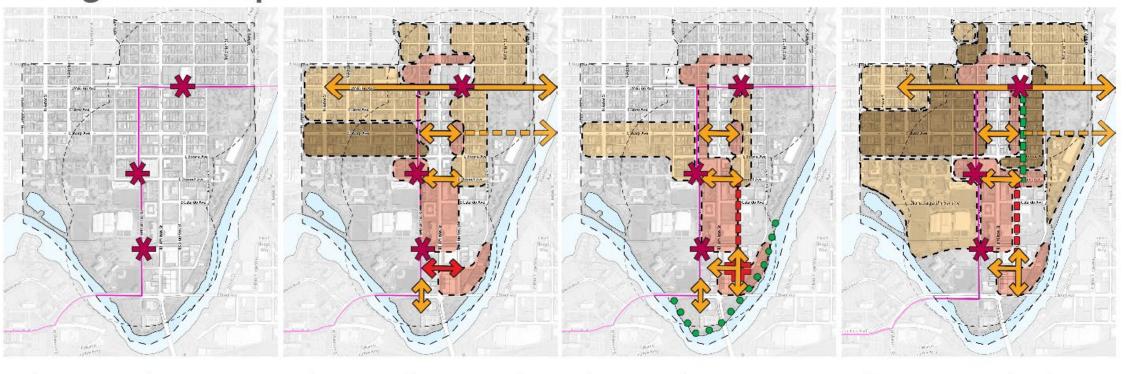
- · Help Shape the Future of the South Logan Area - 05/09/2023
- · SEPA Register: Draft South Logan TOD Plan and the Draft Planned Action Environmental Impact Statement (DEIS) - 05/17/2023
- · Development of Alternatives for the South Logan TOD Project - 03/10/2023
- · Addressing Displacement in South Logan -01/04/2023
- · Community Weighs in on South Logan TOD vision - 11/03/2022
- · City Launches South Logan TOD StoryMap -
- · Reimagining South Logan with Transit Oriented Design - 07/26/2022



Review of Draft Alternatives

Change Area Maps





Alt 1: No Action

Alt 2: Hamilton Crossing

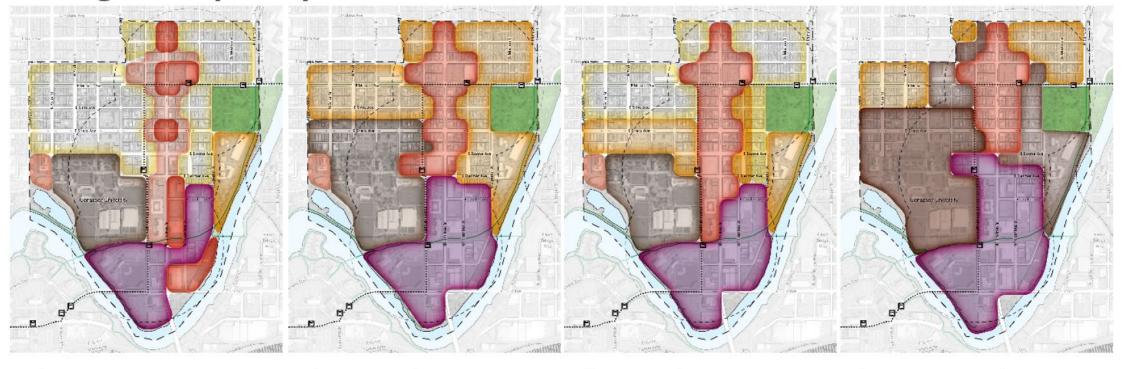
Alt 3: Southeast Riverfront

Alt 4: TOD Emphasis

Review of Draft Alternatives

Mixed-Use - 150' Mixed-Use - 75' Residential moderate intensification Mixed-Use - 45' Residential light intensification City Line station focus Residential High - 70' Residential Med - 40' Residential Low - 30'/40'

Zoning Concept Maps



Alt 1: No Action

Alt 2: Hamilton Crossing Alt 3: Southeast Riverfront

Alt 4: TOD Emphasis

Alternative 1: No Action

Alternative 2: Hamilton Crossing

Neighborhood connections and livability

Enhance multi-modal crossing of Hamilton

Enhance ped/bicycle connection across river

Moderate strategic residential upzoning

Alternative 3: Southeast Riverfront

Transforming SE Riverfront
Area for an amenity rich
mixed-use center

Maximize riverfront connections

Pedestrian focal point at Columbus St with "Springfield Main Street"

Public/private "gap" partnerships

Focused minor residential upzones

Alternative 4: TOD Emphasis

Leverage full TOD opportunities

Upzoning around BRT stations

Expand mixed use zoning east and west

Columbus St. improvements and greenway

Increased residential upzoning Boone to Mission

Plan Values

- Enhance connectivity, accessibility & mobility in South Logan & to Spokane river
- Support universities & health sciences sectors, innovation & sustainability
- Support job access, diverse industries & employment
- Expand housing options & affordability for residents of all incomes & ages
- Minimize residential & local business displacement
- Build on South Logan's diverse urban context & history with integrity





















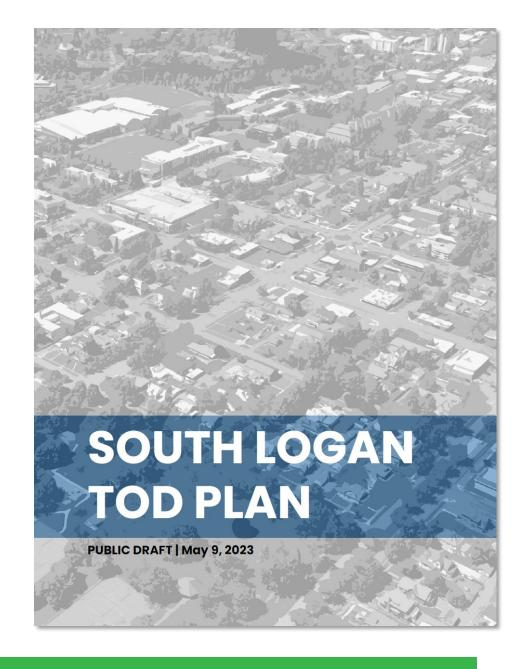


Drawn from Comp Plan, TOD Framework Plan Policies, and preliminary engagement findings from this effort



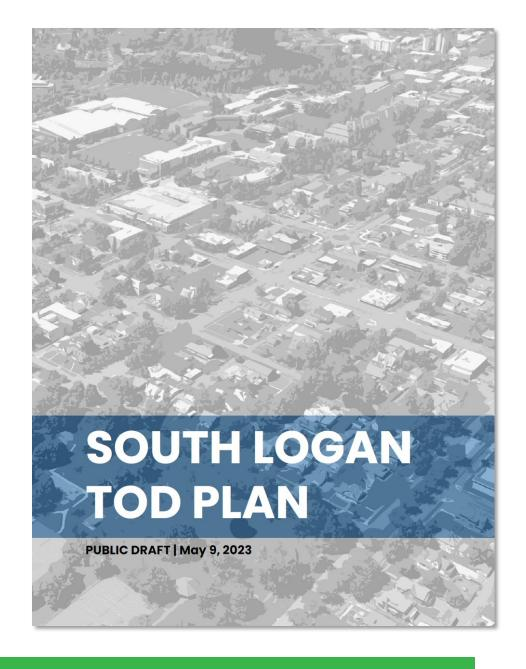
Land Use Goals

- LU-1 Equitable Transit-Oriented Development
- LU-2 Housing Capacity and Variety
- LU-3 Private Investment
- LU-4 Transform the Southeast Riverfront Area
- LU-5 Support Higher Education Institutions
- LU-6 Retail & Services
- LU-7 Recreational Uses & Amenities
- LU-8 Shorelines



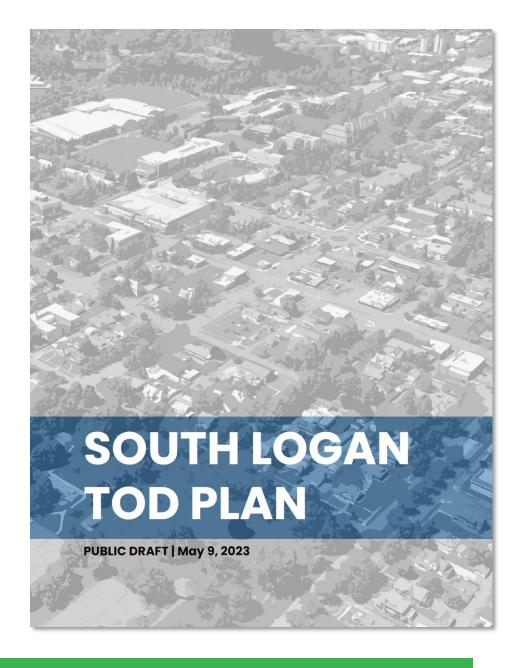
Community Design Goals

- CD-1 Sense of Place
- CD-2 Human scale
- CD-3 Friendlier Streets
- CD-4 Community Space



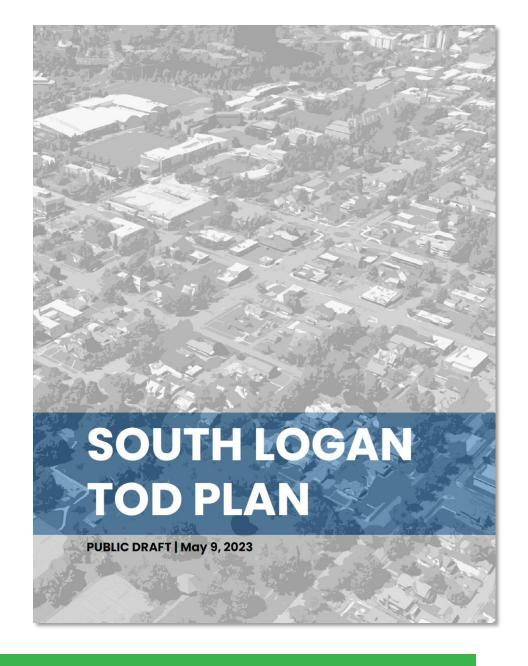
Connectivity Goals

- CT-1 Transit Connections
- CT-2 Improved Circulation along N Hamilton St
- CT-3 Connectivity for People Walking, Biking, or Rolling
- CT-4 Accessibility of Existing Facilities



Sustainability Goals

- SUS-1 Shoreline Protection
- SUS-2 Environmental Innovation
- SUS-3 Decarbonization




Draft Environmental Impact Statement

- The Draft EIS includes the range of "alternatives" to model results and impacts of different future scenarios.
 - Existing Conditions
 - Potential Impacts
 - Mitigation Strategies

City of Spokane

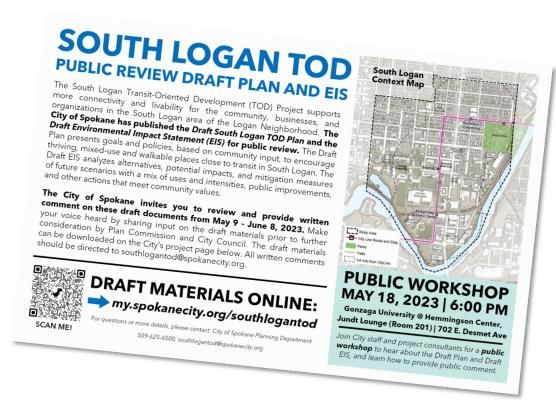
South Logan TOD

DRAFT Environmental Impact Statement



Draft Plan and DEIS Public Comment

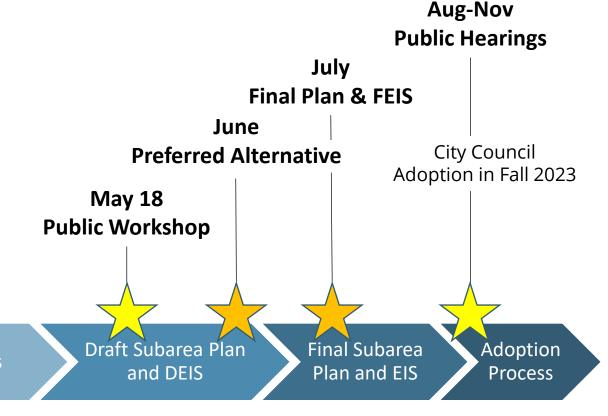
- Public Comment Period
 - Available to download on the City website
 - 30 Day Public Comment Period
 - May 9 June 8, 2023
 - Written Comments to southlogantod@spokanecity.org
- Hosted a Public Workshop on May 18
 - Overview presentation and slides available online



Draft materials online: my.spokanecity.org/southlogantod

Project Timeline

Project materials online: my.spokanecity.org/southlogantod



roject Startup

Existing Conditions

Develop Alternatives

COMMUNITY ENGAGEMENT

2022 Q3

2022 Q4

2023 Q1

2023 Q2

2023 Q3



Next Step:

Development of Preferred Alternative

Subarea Plan Goals and Values Draft Alternatives

Public Comment

Plan Commission Workshop: June 14, 2:00 pm

https://my.spokanecity.org/bcc/
commissions/plan-commission/

Preferred Alternative

The final **preferred alternative** may be composed of some combination of the three different alternatives, based on feedback.

